JOURNAL OF THE BOMBAY NATURAL HISTORY SOCIETY

1972 AUGUST

Vol. 69

No. 2

Home Range and Food Habits of the Nilgiri Langur, Presbytis johnii

BY

ROBERT H. HORWICH Chicago Zoological Society, Brookfield, Illinois, U.S.A.

(With two text-figures)

The disastrous effect of replanting Eucalyptus trees in place of natural forest in South India for short term economic benefits is rapidly causing the deterioration of the fauna indigenous to South India (Daniel & Kannan 1967). The Nilgiri langur, *Presbytis johnii*, is one such endangered species. This monkey is endemic to the evergreen shola areas in the Nilgiri mountains, where I studied it in an effort to understand some of its ecological needs as an aid to its preservation.

This paper offers data on the food habits and home range of three troops of langurs that were studied at Periyar sanctuary in Kerala from March 20 to May 13, 1968, for about 270 contact hours. The period of study just prior to the rainy season, was one of transition in vegetational growth, which enabled observations to be made on the changing diet of these monkeys.

When located, each troop was usually followed and continuously observed with 8×35 binoculars. If observations were terminated temporarily, the troops could usually be found again and observations were resumed. During ten observation days, troops were continually under observation from sun-up to sundown except for a short break in the morning and around noon. Visual sighting cf food choices were made and leaf remnants were then immediately collected from the ground after the troop had moved to another area.

RESULTS

Home Range and Territoriality

The three troops which were studied numbered 27, 7 and 21. They were located in that order on a long peninsula of deciduous and evergreen forest which extended into the man-made sanctuary lake from the north. The peninsula area studied was approximately 1.5 km long by 0.3 km wide (Fig. 1). Troops on this same peninsula were studied in 1963 by Tanaka (1965). The areas occupied by his troops B, C and D (numbering 14, 13, 25) correspond almost exactly to the areas of my Troops 1, 2 and 3. Although there is no other evidence of these being the same troops, there is a constancy of the home range areas. At least this allows a comparison of the utilization of the same areas by two troops of different sizes (although historically they may represent a single troop). At no time during the two month study was any troop seen out of the home range areas designated nor in any other troop's home range except in the border overlap zones. This observation leads me to the belief that home range and territory in this species are essentially synonymous.

Fig. 1a and 1b shows the continuously observed trails of each of the three troops and those of one lone male. The concentration of the trails shows the localization of movements around certain preferred feeding and resting areas ('core areas', Kaufmann 1962). Although they had a number of general areas preferred for midday resting or night time sleeping, they were not absolute in their choice and these probably changed seasonally. In contrast, Common langurs, *Presbytis entellus* (Jay 1965; McCann 1933; Prater 1948) and *Colobus guereza* in Africa (Marler 1969) seem to be more rigid in returning to their sleeping sites. The *Colobus* were apparently faithful for periods as long as five years.

The core areas of the Nilgiri langurs seem to change seasonally depending on the availability of preferred food. A map displaying the two main vegetation types (Fig. 2), when compared to Fig. 1a and 1b, shows that most of the activity in all three troops during this deciduous growth season was confined to the deciduous areas. Earlier data on a troop in Troop 3 territory (Tanaka 1965) in contrast, shows a preference for the evergreen areas during January and February. Tanaka's troop often slept the night in the northeast area where my lone male sometimes rested in the midday (Fig. 1a). Common langurs in North India also show this shift in core areas between use in the dry season and the monsoon season (Jay 1965).

Table 1 exhibits the difference in area used by the three troops. Excluding non-forested areas or built-up areas, each troop had available for use 5.0-7.1 hectares of which only 34-67% was used or 2.3-3.9 hectares per troop. This represents .11 - .56 hectares per individual

available. These data seem to indicate that the amount of the territory used doesn't depend on the size of the troop, probably because the troop acts as a unit and food was plentiful at this time of the year. The smallest troop, Troop 2, travelled greater distances in general and was much more erratic than the other troops, which moved in a very regular characteristic manner similar to an accordian, with the first half of the troop moving and then resting or eating while the other half remained eating and resting and then eventually followed. As they rejoined the first half, the latter would just be beginning to move.

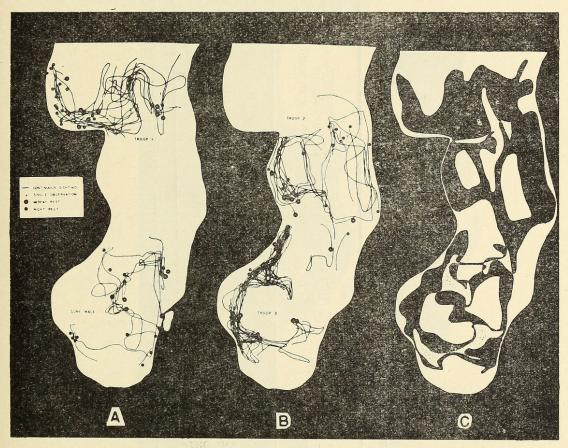


FIG. 1. Home ranges of three troops of Nilgiri langurs and a lone male on the peninsula at Periyar.

(A) Continuous trails of Troop 1 (top) and lone male (bottom);

(B) Continuous trails of Troop 2 (top) and Troop 3 (bottom);

(C) Home ranges of Troops 1, 2, 3 and lone male (in black) and the overlap zones between troops (stippled).

In addition, judging from Tanaka's (1965) work, although the territory size doesn't appear to have changed, the troop size within each territory did change considerably (Table 1). This again indicates no correlation of troop size to territory size, contrary to Poirier's (1968b; 1970a) beliefs. Poirier also mentioned that the concentration and type of food plant in the home range played a major role in determining its size. A comparison of the gross estimates of evergreen and deciduous

Troop Total area Area open (hectares) for use (hectares) hectares)	en Area used (hectares)	% Area used	Hectares/ individual			
			available	% Evergreen/ deciduous within area used	Hectares evergreen/ deciduous within area used	Troop size
	3.4	68	•13	40/60	1.4/2.0	27 (14)
2 7'3 7.1	3.9	55	•56	40/60	1.6/2.3	7 (12-13)
3 8.3 7.0	2.3	33	•11	60/40	1.4/ .9	21 (25)
				and the second s		

腹

TABLE 1

ASSESSMENT OF AREA AND ANIMALS FOR EACH TROOP OF LANGURS OBSERVED

258 JOURNAL, BOMBAY NATURAL HIST. SOCIETY, Vol. 69 (2)

hectares used (Table 1), supports this view. A relatively constant amount of evergreen forest was used per troop (1.4-1.6 hectares). Since the monkeys are wasteful of the food and since neither Poirier (1968b) nor I noted a lack of food, then perhaps a certain area of evergreen forest may be necessary for each troop for some reason other than food.

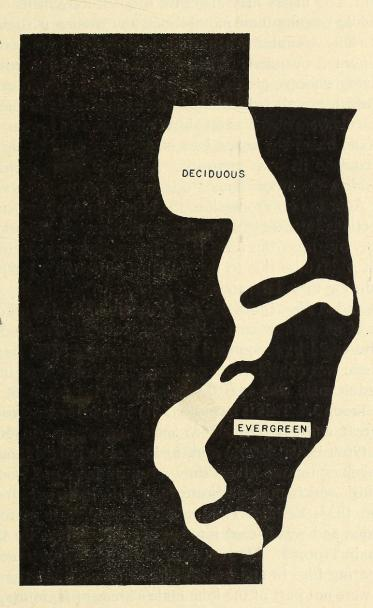


FIG. 2. Vegetational map of the peninsula.

Fig. 1c shows the zones of overlap and the relationship of troop territories to each other. These areas are small defended overlap areas similar to those noted in Lutongs, *Presbytis cristatus* (Bernstein 1968), the African *Colobus guereza* (Marler 1969), and South Indian Common Langurs (Yoshiba 1968). The Nilgiri langur male actively defends these borders against adjacent troops. Defence of these territories was noted between adjacent troops on 5 occasions, 4 of which were between Troops 1 and 2. The displays, vocalizations and chases in these cases

260 JOURNAL, BOMBAY NATURAL HIST. SOCIETY, Vol. 69 (2)

directly involved only the single adult male of each troop. Typically, each of these males would sit on a high tree branch, open his mouth exposing his lower incisors and emit a continual low-pitched buzz which sounded like a creaking door (creaking mentioned by Poirier 1968a). This would be answered by the other male from about 25 metres away or more. The males may also give a quick movement of the head upwards while keeping their mouth open and closing it slightly as if biting the air. This is similar to behaviour exhibited by both males and females toward human intruders. Then one male would run toward the other often giving whoops, grunts, hiccups, or hahhah (hoho) calls (see Poirier 1968a) which are all indications of an excited state in the langurs as all of these calls were heard as an alarm response to a human intruder. One male would chase the other into its territory only to be chased immediately back to its own territory. A similar chase exchange occurs in South Indian Common langur one-male heterosexual groups (Yoshiba 1968). After the confrontation, the Nilgiri troops then moved in opposite directions into their respective territories. A specific indication of a territory overlap from these troop interactions is seen in Fig. 1c at the top right which was due to the violation of Troop 2 territory by Troop 1 male during these interactions.

As noted in Fig. 1c, except for this area of territorial disputes, cohabitation of an area is rare. However, between Troop 3 and the lone male who could be recognized by the missing middle finger on his left hand, there was considerable overlap. This male was thought to be a young adult male who was displaced from the troop by the dominant male of Troop 3. This is based on: (1) his close association with Troop 3, (2) great amount of male to male aggression in Nilgiri langurs (Poirier 1969; 1970a; 1970b) and (3) lone male Nilgiri langurs and Common langur non-group males show scars on faces and bodies as a result of fighting, which may indicate their displacement from the troop (McCann 1933; Yoshiba 1968). This scarred male performed all activities alone and was forced into the evergreen areas by the movements of the main Troop 3. He kept clear of the main troop most of the time. In comparing Fig. 1a and b with Fig. 1c one can see that the areas of overlap were not part of the lone male's areas of main usage. Similarly, in the North Indian common langur, non-group males which overlap the range of the bisexual troop will avoid using the overlapping areas when the troop is nearby (Jay 1965).

The only times the lone male approached Troop 3 was on three occasions in which he seemed interested in establishing friendly contacts with the young juvenile males in Troop 3. This is another indication that he was probably a member of Troop 3 at one time. In all observations of all troops it was only the males which seemed to stray from the main troop to any degree. The adult male would occasionally

move a distance from the troop in order to feed from a particular tree. In one case, Troop 2 male seemed to lose his troop and upon noting it directly across the road from him where no tree pathways existed, he raced about 365 metres in 10 minutes, up one side and down the other side of the road in the tree pathways to rejoin the troop, pausing to stop on a number of occasions. The three juvenile males of Troop 3 were also seen to wander a short distance away from the troop on three occasions; on two of these they were joined by the lone male. During these periods the lone male approached the juveniles, giving coughs, uh-uh sounds, and a musically modulated sound expressed phonetically as eh-uh-ol. The juveniles seemed to pay him very little attention but would move away when he came too close. In the third instance the lone male was seen eating near three juvenile males but he made no attempt to join them and later moved away. This may be a possible rudimentary beginning of an all-male troop formation which exists in Nilgiri langurs (Poirier 1970a), common langurs (Ripley 1967; Jay 1965; Nolte 1955), and Presbytis cristatus (Furuya 1961-62).

Food Utilization and the Changing Diet

The main areas utilized for feeding and resting were the deciduous areas since it is at this time of year that the vegetation changes radically. During the study periods new buds, leaves, and flowers of the deciduous plants were emerging and the general food habits changed with the plant growth. Table 2 shows the general transition in feeding that took place. During late March and early April the tender new leaves of Pterocarpus marsupium, Grewia tiliaefolia, Stereospermum sp., and Dalbergia latifolia were eaten along with leaves and leaf midribs of Tectona grandis and Ficus sp. as well as fruits of Artocarpus hirsuta and Actinodaphne madraspatana. By mid April the main diet had narrowed to just teak (Tectona grandis) leaves, Aini (Artocarpus hirsuta), fruits of Actinodaphne madraspatana and a return to older leaves of *Pterocarpus marsupium*. These langurs seem to show a greater variety of foods eaten than common langurs in Ceylon, which, during any one point in the seasonal cycle, eat about 1 to 4 staple items plus 3 to 8 items in lesser quantities (Ripley 1970).

In general, tender leaves and buds, fruits, and often flowers were the preferred parts of the plants. In reference to individual plant species certain aspects of the plant were preferred and eaten when they emerged. Certain food preference progressions are very noticeable in Table 2, particularly in *Pterocarpus*, *Grewia* and Teak. *Grewia tiliaefolia* presents the best instance of seasonal progression of food preference in one plant species. The leaf buds were taken when they first developed March 27-29 after which the tender leaves were eaten from March 29-April 15. By this time the leaves were well developed and the


WOONLY INFORTH TO MILLER THERE TO OTHER	—old leaf —tender leaf, buds	-fruit -fruit	-leaf midrib -tender leaf	-flower -tender leaf leaf bud	-fruit	-fruit	-flower	flower old leaf tender leaf	-fruit
	Pterocarpus marsupium —old leaf —tender lea	-fruit -flower -tender lea -leaf bud	Tectona grandis (teak) —leaf midri —tender lea —leaf bud	Stereospermum spflower tender lea leaf bud	Artocarpus hirsuta — fruit	Actinodaphne madraspatana —fruit	-flower	-flower old leaf tender lea	-fruit

TABLE 2

SPECIES OF PLANT EATEN BY NILGIRI LANGUR

262 JOURNAL, BOMBAY NATURAL HIST. SOCIETY, Vol. 69 (2)

Myristica malabarica —fruit		10				-010	303	1011 .016	149- 970			
Erythrina indica —tender leaf	v -					180						
Acacia sp. (thorn vine) —flower —leaf												
Lagerstroemia lanceolata –flower												
Sterculia sp. —fruit				19.9.5								
Acacia sp. —leaf												
Gnetum sp. (vine) —leaf												1
Ficus sp. (strangler) —leaf			· · ·									
Lantana camara (aculeata) —fruit —flower —leaf, stem		yini)	bas.1 ko									
Cinnamomum zeylanicum —tender leaf												
Terminalia paniculata (?) —old leaf —tender leaf, bud			14A									n zių s bosos
Date	19	24	29	3	~~~~~~~~~~~~~~~~~~~~~~~~~~~~~~~~~~~~~~~	13	18	23	28			
		March				April	il				y	CI
——————————————————————————————————————	= supplementary part of the diet. > leaf; Gmelina arborea flower; fern leaflet; Mangifera indica (wild mango) leaf; Myrta- eltata leaf; Phyllanthus emblica leaf; Callicarpa tomentosa flower; Litsea sp. tender leaf; (Ligustrum?) leaf; Rubeaceae leaf; Myrtaceae leaf; Leguminaceae vine; Dilleniaceae (Dille- idrib; Meliosma wightii (?) leaf; Vernonia monosis (?) leaf.	tary pa elina ar Phyllan ?) leaf ; sma wi	mentary part of the diet. <i>Gmelina arborea</i> flower; eaf; <i>Phyllanthus emblica</i>] rum?) leaf; Rubeaceae les <i>Meliosma wightii</i> (?) leaf; J	e diet. ower ; <i>nblica</i> le ceae lea leaf ; V	fern lea saf ; Ca f; Myrt ernonia	flet; <i>I</i> Illicarpo aceae le monosi	Mangife 1 tomen 2af; Leg 2 (?) lea	ra indico tosa fio cuminac	a (wild wer ; L eae vine	fern leaflet ; Mangifera indica (wild mango) leaf ; Myrta- eaf ; Callicarpa tomentosa flower ; Litsea sp. tender leaf ; f; Myrtaceae leaf ; Leguminaceae vine ; Dilleniaceae (Dille- vernonia monosis (?) leaf.	leaf; l . tender niaceae	Myrta- r leaf ; (Dille-



Pterocarpus marsupium	—old leaf —tender leaf, buds		
Grewia tiliaefolia	—fruit —flower —tender leaf —leaf bud	unripe	
Tectona grandis (teak)	—leaf midrib —tender leaf —leaf bud		
Stereospermum sp.	—flower —tender leaf —leaf bud		
Artocarpus hirsuta	—fruit		
Actinodaphne madraspatana	—fruit		?
Bignoniaceae sp.	-flower		1
Dalbergia latifolia	—flower —old leaf —tender leaf	 	
Ficus sp.	—fruit —leaf midrib		11

SPECIES OF PLANT EATEN BY NILGIRI LANGUR

			March	h			Ap	ril			1	May	
Date		19	24	29	3	8	13	18	23	28	3	8	13
Terminalia paniculata (?)	—old leaf —tender leaf, bud												1
Cinnamomum zeylanicum	—tender leaf											-	
Lantana camara (aculeata)	—fruit —flower —leaf, stem											 	L
Ficus sp. (strangler)	—leaf												
Gnetum sp. (vine)	—leaf					-					-		
Acacia sp.	—leaf										1.3		
Sterculia sp.	—fruit												
Lagerstroemia lanceolata	flower				2		-						
Acacia sp. (thorn vine)	—flower —leaf						-						
Erythrina indica	—tender leaf												
Myristica malabarica	—fruit		1										

=main part of diet;=supplementary part of the diet.
 Also eaten: Bischofia javanica leaf; bamboo leaf; Gmelina arborea flower; fern leaflet; Mangifera indica (wild mango) leaf; Myrtaceae fruit; Macaranga peltata leaf; Phyllanthus emblica leaf; Callicarpa tomentosa flower; Litsea sp. tender leaf; Ficus sp. fruits; Oleaceae (Ligustrum?) leaf; Rubeaceae leaf; Myrtaceae leaf; Leguminaceae vine; Dilleniaceae (Dillenia?) leaf; Entada leaf midrib; Meliosma wightii (?) leaf; Vernonia monosis (?) leaf.

JOURNAL, BOMBAY NATURAL HIST. SOCIETY, Vol. 69 (2)

262

HOME RANGE AND FOOD HABITS OF NILGIRI LANGUR 263

264 JOURNAL, BOMBAY NATURAL HIST. SOCIETY, Vol. 69 (2)

langurs ate the flowers almost exclusively from April 13-26. Their interest in *Grewia* decreased until only occasionally were unripe fruits taken around April 25-26.

In regard to the fully developed tender leaves and older leaves of certain species only parts of the leaf were preferred. Indication of this can be seen in analyzing leaf fragments discarded by the langurs which were collected from the forest floor. Langurs preferred only the proximal stem end and the midribs of the teak leaf although they would eat the whole leaf occasionally. This part was tougher and tasted more sour and bitter to the observer than the softer blade of the leaf. Poirier (1970*a*) also noted that most food eaten had a distinctly bitter taste. Table 3 shows the part of the leaf eaten relative to the size of the leaf. These leaves were collected randomly from loose leaves under langur feeding spots.

Table 3 indicates that the larger teak leaves are the ones most frequently taken and eaten. Of these only the proximal stem tip is eaten

	A	mount of Lea	af Eaten			
Leaf size, length in mm	untouched	ripped only	bitten	aten	eaten	eaten
25 50 - 75 75 - 100 100 - 125 125 - 150 150 - 250 250	2 1 4 1 1	··· ·· ·· 1 ··	 2	 20 29	 	··· ·· ·· ··

AMOUNT	AND	SIZE	OF	TEAK	LEAVES	PREFERRED

TABLE 3

or the tip and the midrib are eaten. The leaf stem is held in the mouth and then one side of the leaf at a time is torn back and discarded or left hanging until $\frac{1}{2}$ - $\frac{3}{4}$ of the midrib is eaten and the uneaten part is then discarded. This whole process takes about 25-30 seconds per leaf to perform and is done continuously with 5-10 seconds between leaves. When eating the whole leaf the langur grasps the leaf in one hand which rolls the leaf together and the langur then takes a bite from the rolled leaf until it has either finished the leaf or lets the remaining part drop.

Table 4 shows similar preference in a species of *Ficus* which had leaves covered with reddish fuzz. Most of the leaves taken were 75-150 mm and the langurs seemed to prefer the 105-125 mm ones of

orta da 1		veim. Ta le distat	all di roc nuo autor, Fhat t	al à bea bea bea
		Total	$\frac{31}{4}$	omeyoos laton mor laton mor Silaton S
	ned	a eaten	. : : : : : : : : : : : : : : : : : : :	
	Amount of midvein consumed	aten	: :141 274 6	
ERRED	ount of mid	4 eaten	: :1%011	
LEAVES PREFI	Amo	1 -2 ripped and eaten	: : : : : : : : : : : : : : : : : : :	
SIZE OF Ficus		Stipules bitten and eaten	::	TABLE 5
AMOUNT AND SIZE OF Ficus LEAVES PREFERRED		' tasted '	:: 5: -::	najoveč reslano statu o statu o na
Α		ripped only		n acont ci cicost
		untouched	: :	Au thu koua extender thates
		Leaf size Length in mm	25 25-50 50-75 75-100 100-125 125-150 150-175	dacadiana a dacadiana udiyleg aragame ce of Ecc

Amount of the distal end eaten $>\frac{1}{2}$ $<\frac{1}{2}$ $\frac{3}{4}$ $<\frac{3}{4}$ 171328

AMOUNT OF THE ROSEWOOD LEAVES EATEN

-world -

TABLE 4

HOME RANGE AND FOOD HABITS OF NILGIRI LANGUR 265



Horwich, R H. 1972. "Home Range and Food Habits of the Nilgiri Langur Presbytis johnii." *The journal of the Bombay Natural History Society* 69, 255–267.

View This Item Online: https://www.biodiversitylibrary.org/partpdf/152217 Permalink: https://www.biodiversitylibrary.org/partpdf/152217

Holding Institution Smithsonian Libraries and Archives

Sponsored by Biodiversity Heritage Library

Copyright & Reuse Copyright Status: In Copyright. Digitized with the permission of the rights holder License: <u>http://creativecommons.org/licenses/by-nc/3.0/</u> Rights: <u>https://www.biodiversitylibrary.org/permissions/</u>

This document was created from content at the **Biodiversity Heritage Library**, the world's largest open access digital library for biodiversity literature and archives. Visit BHL at https://www.biodiversitylibrary.org.